

EDUCATION AND TRAINING IN THE SPACE SECTOR IV: DO THE CURRENT SKILLS IN EUROPE MEET THE MARKET NEEDS?



Francesca Albanese

Senior Business development specialist Education & Corporate Academy

February 23rd 2023

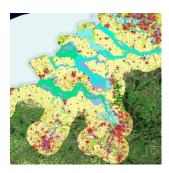
Simplifying the complexity of space













Planetek Group

Bari, Roma, Athens











Founded in 1994

Almost 80 people in Planetek Italia

- > 30 people in Planetek Hellas
- > 8 M€ turnover
- > 15% R&D investment





Key Technologies

Earth Observation



Space Software



Spatial Data Infrastructure & GIS





Location Based Systems



Benefit Company

We are strongly committed to operate in a responsible, sustainable and transparent way towards people, communities, environment.















Business Units

- SpaceStream
- Government & Security
- Business to Business



Partnerships

Products we distribute



ICEYE



Geospatial Software



Satellite Imagery









Diamond Partner

Leading software solutions for Earth Observation and geospatial data management

Dealer

WorldView Constellation, GeoEye-1, QuickBird, IKONOS

Deimos-1, Deimos-2, Theia, Iris (video)

Spot, TerraSAR-X Pléiades Neo

RapidEye, PlanetScope, SkySat



Awards \ B \ B

2020-2021 SME Welfare Index Report 2020

Listed in the top 100 Italian companies, was named as Welfare Champion for its activities and support to employees.

2019 World Smart City Award 2019

Urban Environment award to Rheticus® use case Hera Group multi-utility at World Smart City Congress 2019.

2018 Wichmann Innovation Award 2018

Best Software award to Rheticus® at the Wichmann Innovation Award 2018, during the INTERGEO 2018.

2017 European EO Company of the Year 2017

"European EO services Company of the Year 2017" awarded by the **EARSC** association.

2017 Hexagon Social Media and Marketing Award

"Social Media and Marketing Award" awarded by Hexagon Geospatial at the HxGN live 2017 event.

2016 Best Practices for Innovation 2016

Rheticus® Displacement has been awarded the "TIM Telecom award for innovation" at the **10th edition of "Premio Best Practices per l'innovazione"**.

2016 European EO product of the Year 2016

Rheticus® Displacement was listed among finalists of the "Product of the Year" competition and Planetek among the top 5 of the **EARSC Company Award.**



2016 **OPENGEODATA Italia Association Award**

Best Italian Company for the use of Open Satellite Data and Open Geospatial Data.

2016 SME Welfare Index Report 2016

Listed in the top 100 Italian companies. Its Welfare Index was noticeably higher than the average of the sector, with an exceptional sensitiveness for the educational & training areas, and the support to employees.

2015 PREMIO INDUSTRIA FELIX 2015

Awarded as the best company in Aerospace sector and listed in the top 25 companies in Apulia region.

2014 INSPIRE Conference 2014: smeSpire Challenge Award "Best Practices for INSPIRE" awarded to getLOD application.

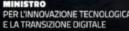
2013 INSPIRE Conference 2013: Award for Academic Excellence and Innovation in INSPIRE

For the "innovative activities in the field of INSPIRE and SDI development".



OSIRIDE - SOLUZIONI OPERATIVE PER IRIDE







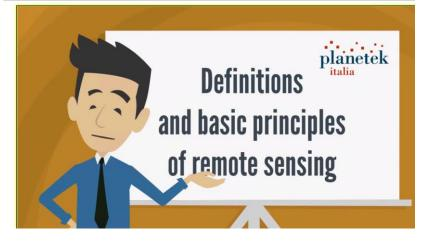
DIPARTIMENTO
PER LA TRASFORMAZIONI
DIGITALE



MINISTERO DELL'ISTRUZIONE



eesa













Cooperations, agreements and partnerships with academia



















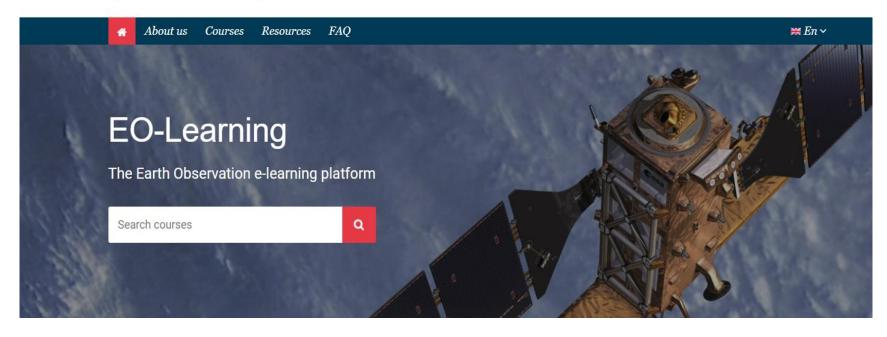












E-learning platform dedicated to the world of remote sensing and Earth Observation, and it is part of the activities of Planetek Academy.



http://eolearning.planetek.it

Target Memberships in Education field





http://www.eo4geo.eu/alliance/







From 2019 to 2022




GeoXperience Webinar

Planetek Italia

41 video 1.668 visualizzazioni Ultimo aggiornamento in...







I GeoXperience Webinar sono seminari on-line a partecipazione libera e gratuita organizati da Planetek Italia.

L'obiettivo è condividere la conoscenza e le esperienze su temi di particolare importanza per chi opera nel settore della Geomatica e dell'informazione Geospaziale. Scopri tutti i webinar su

http://www.planetek.it/formazione/webinar/geoxp



Big Data Satellitari a Supporto delle Water Utilities

Planetek Italia • 157 visualizzazioni • 1 anno fa



Generazione di modelli 3D del territorio e sistemi per la visione stereoscopica

Planetek Italia • 113 visualizzazioni • 1 anno fa



Anomaly Detection su dati iperspettrali PRISMA in ERDAS IMAGINE

Planetek Italia • 126 visualizzazioni • 1 anno fa



Webinar: The rise of Artificial Intelligence for Earth Observation

Planetek Italia • 342 visualizzazioni • 1 anno fa



Satellite R[e]volution: Nuovi sensori, Analytics e Dati in abbonamento

Planetek Italia • 248 visualizzazioni • 1 anno fa



9

Machine Learning per il riconoscimento automatico di oggetti sulle immagini satellitari

Planetek Italia • 540 visualizzazioni • 2 anni fa



MASTER UNIVERSITARIO DI I° LIVELLO

OPEN INNOVATION & YOUTH ENTREPRENEURSHIP IN THE MEDITERRANEAN AGRIFOOD SECTOR
A new generation of INNOVATION MANAGERS

Co-funded Master course







Ongoing and planned activities





9 Phd

7 with Università and Politecnico di Bari funded at 30% 1 with La Sapienza funded 100%

7 fellowships for young researchers (RIPARTI Initiative from Apulia Region)



Electronic Engineers

SW Engineers

Environmental Engineers

TLC Engineers

Physicists

Aerospace Engineers

Young talents are always welcome

- Undergraduates
- Recent Graduates
- PhDs and PhD students













Thank you

Francesca Albanese albanese@planetek.it



www.planetek.it



/planetekitalia



@planetek



/planetek



www.linkedin.com/company/planetek-italia

